



Eric Saas, ODNR H2Ohio Wetlands Program Manager

Toxic Algae Bloom, Lake Erie, 2011

H2Ohio



MAUMEE BAY STATE PARK

Algal bloom present at Maumee Bay State Park beach August 14, 2019 Have fun on the water, but know that blue-green algae are in many Ohio lakes. Their toxins may be, too.

Be Alert! Avoid water that:

- looks like spilled paint
- has surface scums, mats or films
- is discolored or has colored streaks
- has green globs floating below the surface



Avoid swallowing lake water.

For more information, visit ohioalgaeinfo.com or call 1-866-644-6224.



DANGER

AVOID ALL CONTACT WITH WATER

ALGAL TOXINS HAVE BEEN FOUND AT UNSAFE LEVELS

SWIMMING AND WADING ARE NOT RECOMMENDED KEEP PETS AWAY

> FOR MORE INFORMATION GO TO: WWW.OHIOALGAEINFO.COM OR CALL 1-866-644-6224

CAUTION

HARMFUL ALGAE TOXINS HAVE BEEN FOUND ALONG THE BEACH AND MAY BE PRESENT IN OTHER AREAS OF THE LAKE

AVOID WATER THAT LOOKS LIKE SPILLED PAINT, IS DISCOLORED OR HAS SURFACE SCUMS

> AVOID SWALLOWING WATER AND KEEP PETS AWAY FROM ALGAE

> > FOR MORE INFORMATION GO TO: WWW.OHIOALGAEINFO.COM OR CALL 1-866-644-6224

H2Ohio

A collaborative approach to the issues facing Ohio's water

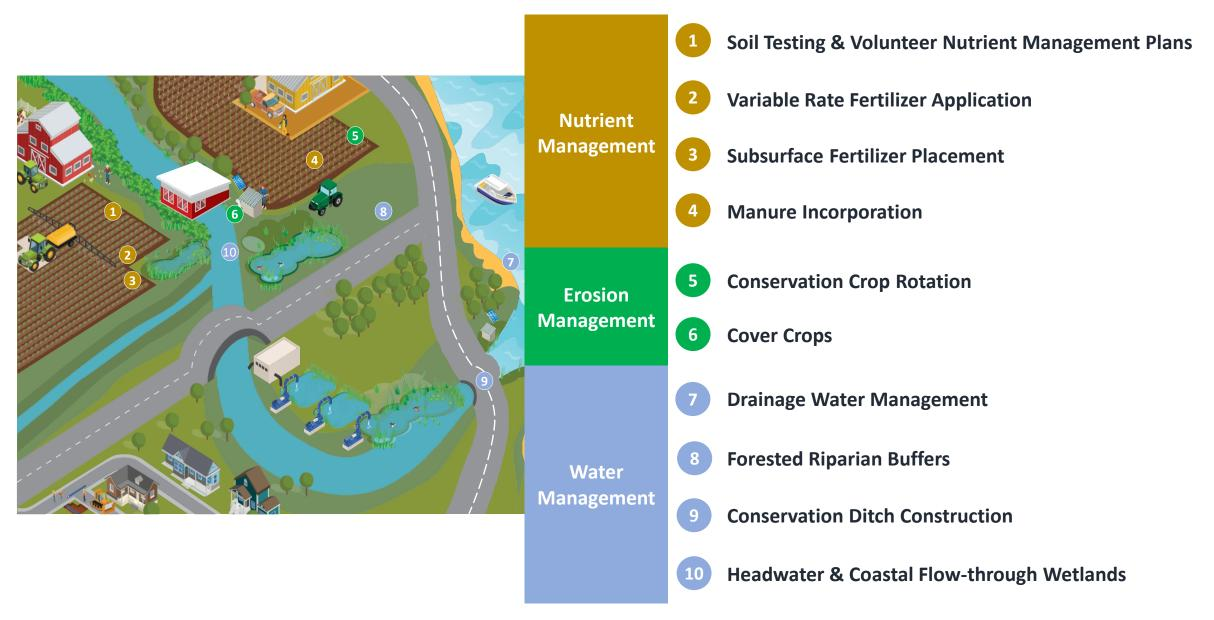
Water Quality

Nutrient Management M

Erosion Management

Water Management


10 Areas of H2Ohio Focused Investment







MAUMEE RIVER FLOODPLAIN (BEFORE)





MAUMEE RIVER FLOODPLAIN (IN PROGRESS)



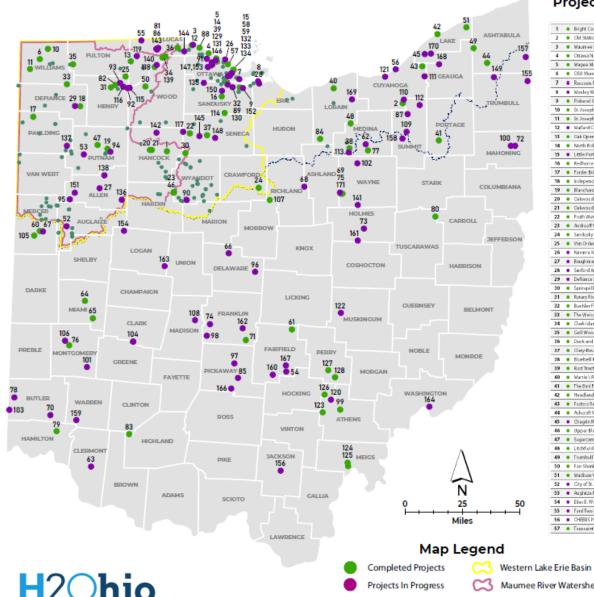


Maumee River Floodplain Restoration

TAVIN TYPE BOD

H2Ohio Statewide Projects (Status)

and Water Quality Incentive Program Projects



Project Key

1 Bright Conservation Area Wetland Restoration Initiative	58 Bohling Marsh Wetland Reconnection	115 Howard Island Acquisition & Feasibility Study
2 Old Station Road	59 Darby Refuge Wetland Reconnection	116 Maurisee River Water Trail Mile 35 Restoration
3 Maumee Bay State Park Wetland Reconnection	60 Burntwood-Langenkamp Wetland Conservation Area	117 City of Fostoria, Masier Flood plain Restoration
4 Ottawa National Wildlife Refuge Wetland Reconnection Projects	61 Brooks Park Wetland Greation & Water Quality Initiative	118 Maumee Floodplain Restoration
5 • Magee Marsh Turtle Creek Bay Wetland Reconnection	62 Chippeera Lake Wetland Restoration	119 • Wiregrass Restoration
6 CSU Montpelier Wetland Restoration	63 • Williamsburg Wetland Treatment System	120 Snow Fork, Acid Nine Drainage Abatement
7 Roccoon Creek Nature Based Barrier Wetland	64 Springcreek Confluence Off-Channel Wetlands	121 Lakefront Reservation Green Infrastructure (CHEERS)
8 Mosday Wildlife Area Wetland Reconnection Project	65 Tipp Gity OF-Channel Wetland	122 Ollon Reservoir Wetland Treatment Train
9 Pickerel Creek Floodplain Restoration	66 O'Donnell Wetland Restoration and Treatment Train	123 Carbondale AMD Doter G&M
10 St. Joseph Confluence Wetland Reconnection	67 Mercer Wetland Complex Restoration	124 Thomas Fork AND Doser C&M
11 . St. Joseph's River Restoration Project	68 Black Fork Forest Preserve Wetland Restoration Project	125 Casto AND Douer D&M
12 Mallard Club Natrient Reduction and Orchid Restoration	69 Funk Bottoms Wetland Restoration	126 Mankey Hallow AMD Dater D&M
13 • Dak Opening: Preserve Wetland Restoration	70 Wertcherter Wetland Restoration	127 . Jobs AND Doser GAM
14 North Ridge Hunt Club Wetland Restoration	71 Walnut Creek Treatment Wetland Restoration	128 Pline Run AND Doser 08M
15 Little Portage Nubrient Reduction & Constal Wetland Restoration	72 Forest Lawn Stormwater Park	129 Obbelaire Wetland Restoration
16 • Redhorse Bend Preserve Wetland Restoration	73 Reconnecting to Killbuck Greek	130 Gorya Parms AgDrainage Treatment
17 Forder Bridge Floodplain Reconnection	74 Hellbranch Meadows Wert Wetland Restoration Project	131 Kontz Wetland Enhancement
18 Independence Dam Canal Reconnection & Wetland Creation	73 East Funk Bottoms	132 Marinewood Treatment Wetland
19 Blanchard River Floodplain Restoration	76 Spring Run Conservation Area Wetland Restoration Project	133 West Lake Shorting Club Wetland Enhancement
20 Cakwoods Nature Preserve Wetland Restoration Project, West	77 Chippewa Greek Floodplain and Wetland Restoration Project	134 Nemecek Wetland Drainage
21 Cakwoods Nature Preserve Wetland Restoration Project, East	78	135 Aldrich Pond Wetland Enhancement
22 • Fruth Wetland Nature Preserve	79 Gorman Heritage Farm Treatment Wotland System	126 Village of Harrod Wetland Restoration
23 Androoff Watland Restoration	80 • Taggarts Watland Enhancement & Acid Mine Drainage Abatement	137 • Little Auglaize Wildlife Reserve Project
24 San dusky River Headwaters Preserve Wetland & Habitat Restoration	81 Bandero Park Restoration	138 Allen County Watter di Restoration
25 Van Order Wetland & Farest Restoration	82 Dry Creek Wetland	139 Delaware Creek Rain Gardens Retrofit
26 Navarre Marsh Wetland Restoration & Reconnection	83 East Fork Riparian Reserve Wetland Treatment System	140 Maumee Towpath Feasibility & Design
27 Baughman Petition Ditch	84 • Woodpecker Ditch - Meachand Wetland Restoration	141 • Kilbuck Reconnection
28 Sarfard Agricultural Drainage Treatment Train Project	85 • Reming Bend Protection and Restoration	142 Yan Buren Dam Removal and Floodplain Wetland Restoration
29 Defiance East River Drive	36 UT CADE Wetland and Stream Restoration	143 Village of Ottawa Hills H2 Ohio Project
30 Springrille Monh Wetland Enternion	Or Cruck Sector Statement and Sector Hence Sector Sector	144 Gits of Gregon Wolf Creek Floadplain fleataratian
31 • Rotary flive nide Preserve Restoration	Se Ceder Point National Wildlife Refuge Pool 2 Coastal Reconnection	145 • Funk DeWald Wetland Restoration
32 Buehler Farms Treatment Wetland	 Winous Paint Conservancy "North Marsh" / "Metager Marsh": D&E Phase 	146 Pader Creek Wetland Restoration
33 • The Weisgerber-Pohlman Nature Preserve Restoration	90 • Killdeer Reservair Wetland Project	147 OttawaWetlandRestoration
34 Gark Island Restoration: Design & Engineering	91 Crane Creek, Lickert Wetland Restoration	148 • Hedges-Boyer Park Wetland
35 Goll Woods Wetland Extension	92 • Mary Jane Thurston Wetlands	149 Sugaridand Preserve North
36 Duck and Otter Greek Wetland and Stream Restoration	91 Juliarz Wetland Restoration	150 Hill Ditch, Toledo Public Schools
37 Clary-Boulee-McDonald Nature Preserve	94 Putnam Oxford Restoration	151 • Huber Floodplain Reconnection
36 Sizebell Preserve Restoration Project	95 • Bizabeth St Stormwater Control (Millage of Spencerville)	152 Pickerel Creek Exit Barrier Wetland
39 Rust Tract Wetland Restoration	96 Perfect Creek Treatment Wetlands	153 Pickerel Dreek West Sarrier Wetland #4
40 Martin's Run Wetland and Stream Restoration Project	97 Generice Jones Floodplain and Wetland Restoration	154 Indian Lake State Park Campground Wetland Restaration
41 • The Bird Family Dog Rehabilitation Project	96 BigDarbs Creek Treatment Wetland	155 Kinsman Wetlands Enhancement Project
42 • Headlands Dunes Coastal Wetland Restoration Project	99 HockingRiver Riparian Restantion	150 • Franklin Valley Wethands Restoration
42 • Fosters Run Restoration	109 Stream, Floodplain, and Wetland Restoration at Mill Creek GC	157 And over Meadlows Wetland Restoration
44 Ashcroft Woods Scali Preserve	101 Holes Greek Restoration and Habitat Enhancement	158 Pigeon Creek Preserve Preservation and Restoration
 Φοποιοι το μου superimetere 45 Chappin River & East Branch Corridor Restoration & Protection Project 	102 • Killbuck Creek Headwaters Preservation & Restoration	159 Simpson Creek Headwaters Restoration at Lander-Deerfield Park
46 • Upper Blanchard River Watershed Project	103 Dry Fork Streambark Stabilization at Gov Babb Matropark	169 Two Glaciers Wotland Restoration
46 • Opper Banchard Near Watershield Project 47 • Sugarcamp 7 Blanchard Habitat Project	104 Rainbow Run Wotlands	160 • Lower Kilbuck Wetland Restoration at Crane Swamp Preserve
Sugarcamp r Branchard Hackter Project Sugarcamp r Branchard Restoration	104 • Rainforwindin Wikitands 105 • Coldwater Wetlands Park	162 Three Creaks Wetland Creation
49 Trumbull Creek H2Ohio 50 For-Shank Living Laboratory	106 Sycamore State Park WetlandRestoration 107 Clear Fork Processe	163 Darby Corridor Treatment Wetlands 164 County Home Deek Stream and Wetland Restoration
51 Madison Village Park Wetlands	108 Merriman Floodplain Restoration	165 • Rainbow Run Wetland 2
52 Gity of St. Marys Treatment Train	109 RiverwoodProject	166 Mullins Off Channel Wetland
53 Auglaize River Riparian and Wetland Restoration	110 Sagamore Hills	167 Shelly Lakes Wetland Creation/Restoration - Hocking River Cons. Corrice
54 • Eliza 8. Wagner Preserve	111 Chagrin River Headwaters Restoration	169 American Crastian Lodge Dam Removal and Stream Restoration
55 Ford Two Stage Ditch 56 OHEERS Project: Floating wetlands	112 • Twinaburg Heights Preserve	169 Gerber Property Stream and Wetland Restoration
	113 Little Killbuck Watershed Divide	170 Chagrin Floodplain Restoration & Protection



Maumee River Watershed Water Quality Incentive Program Projects \sim Lake Erie/Ohio River Watershed Divide

November 20, 2023

H2Ohio THE NUMBERS

1701/ wetland projects o

\$143 million

to support wetland project implementation o

completed projects

nonprofit conservation partners engaged

130,000+ acres of watershed filtered by wetland projects

150+

landowners incentivized to establish wetlands and wooded riparian buffers through Lake Erie CREP

15,500 🖒 acres of wetland and ecosystem restoration

threatened or endangered species dependent on wetlands; many will benefit from this additional habitat

160K trees planted in wetland buffers



Fruth Wetland Nature Preserve

All the server

-K

Bright Conservation Area Wetland Restoration Initiative

Redhorse Bend Floodplain Reconnection

Headlands Dunes Coastal Wetland Restoration Project

Springcreek Confluence Off-Channel Wetlands

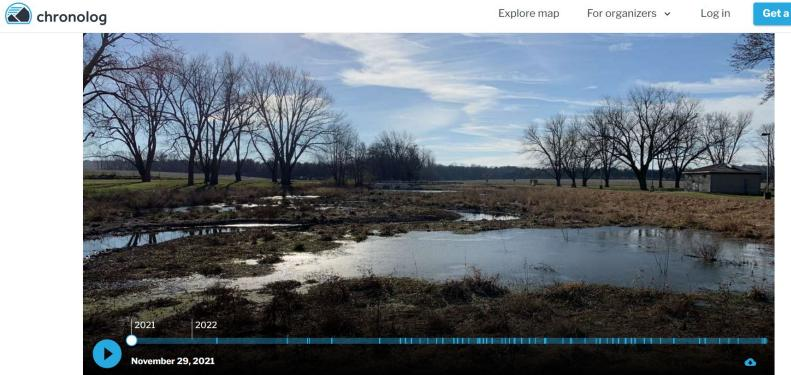
Brooks Park Wetland Creation and Water Quality Initiative



CROWD-SOURCED TIMELAPSE

Chronolog.io/project/OHO

















ERIC SAAS Eric.Saas@dnr.ohio.gov

H2.ohio.gov/Natural-Resources @H2ohio







